#### WIRELESS UNDERGROUND SENSOR NETWORKS FOR OBSTRUCTION-FREE AND PERMANENT SOIL MOISTURE MONITORING

#### Mehmet Can Vuran

#### Suat Irmak

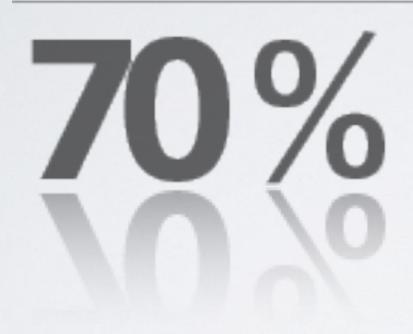
Computer Science and Engineering Biological Systems Engineering University of Nebraska-Lincoln



- Founded in 2007
- Current members: 5 Ph.D, I M.S., I UG student
- Graduates: 3 Ph.D, 6 M.S., 8 UG (1 M.S.)
- Graduates: Microsoft, Nvidia, Garmin, National Instruments
- Collaborators: CSE, BSE, SNR, CBA, Int. Crane Found., Ohio State



# A0% population increase by 2050, doubling the demand for food and feed



of all freshwater withdrawals are for agriculture

are for agriculture

#### THE PROBLEM: WATER SCARCITY

Credit: waterforfood.nebraska.edu






#### Need more crop for drop!

#### THE PROBLEM: WATER SCARCITY


Credit: usgs.org

# MAKING SOIL TALK

Understand (sensors)
Communicate (wireless)



#### SENSOR-GUIDED IRRIGATION MANAGEMENT



Up to 40% improvement in water use efficiency is possible with in-situ soil water content measurements

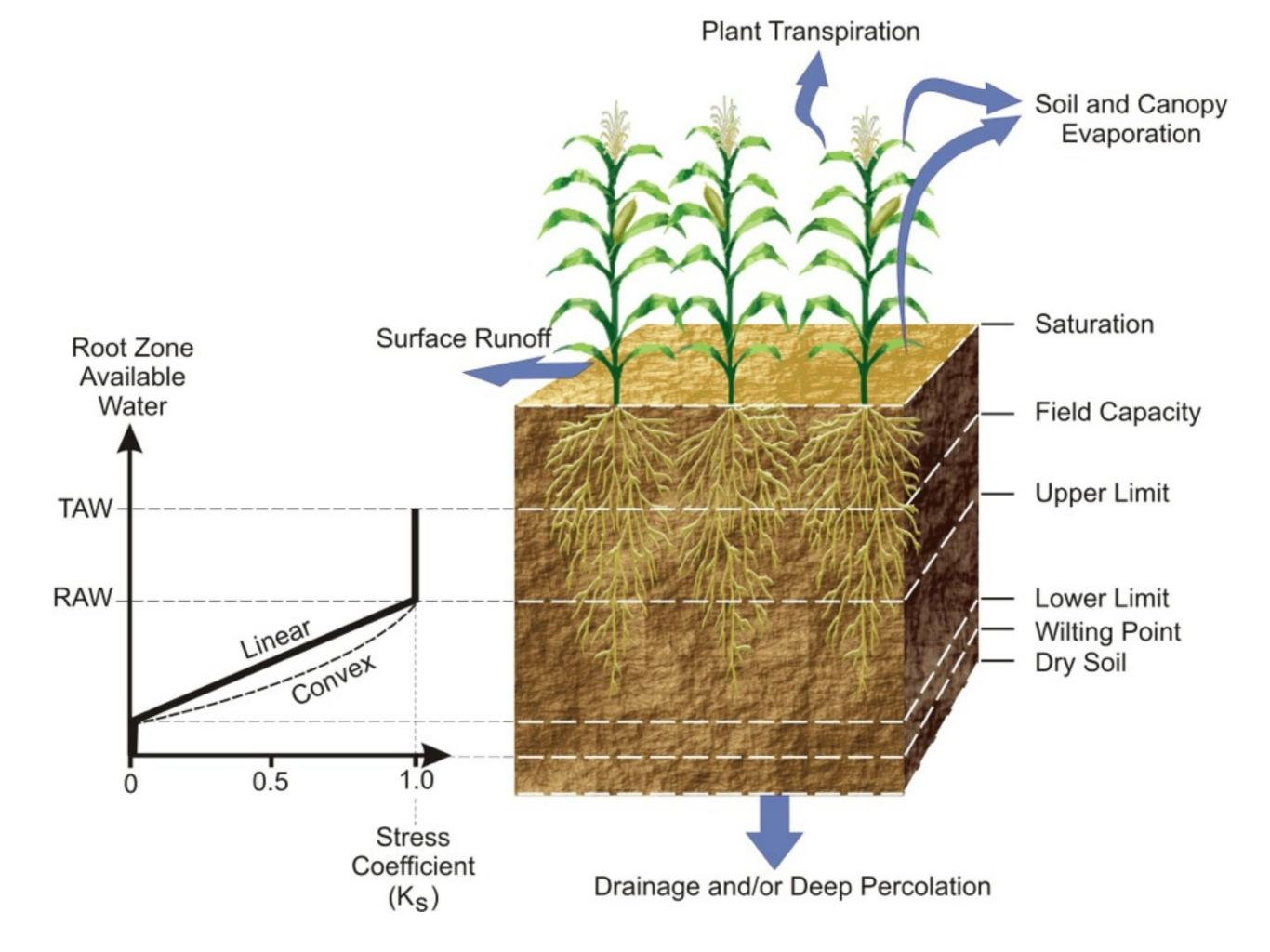


S. Irmak, et.al., ``Watermark granular matrix sensor to measure soil matric potential for irrigation management," *University of Nebraska-Lincoln Extension Circular*, EC783, 2006.

# HOW DO WE MEASURE SOIL WATER CONTENT?

- Gravimetric sampling (direct, standard!)
- Electrical resistance units (granular matrix sensors-Watermarks)
- Pseudo transit time
- Neutron probe (standard!)
- Gamma ray attenuation

- TDR (Time-domain reflectometry)
- FDR (Frequency-domain reflectometry-capacitance sensors)
- Heat dissipation
- Filter paper technique
- Remote sensing









#### CAPACITANCE SENSOR



#### TIME DOMAIN REFLECTOMETER SENSORS



#### FREQUENCY DOMAIN REFLECTOMETER SENSORS





## NEUTRON ATTENUATION PROBE

The most accurate soil moisture sensing method exist today!

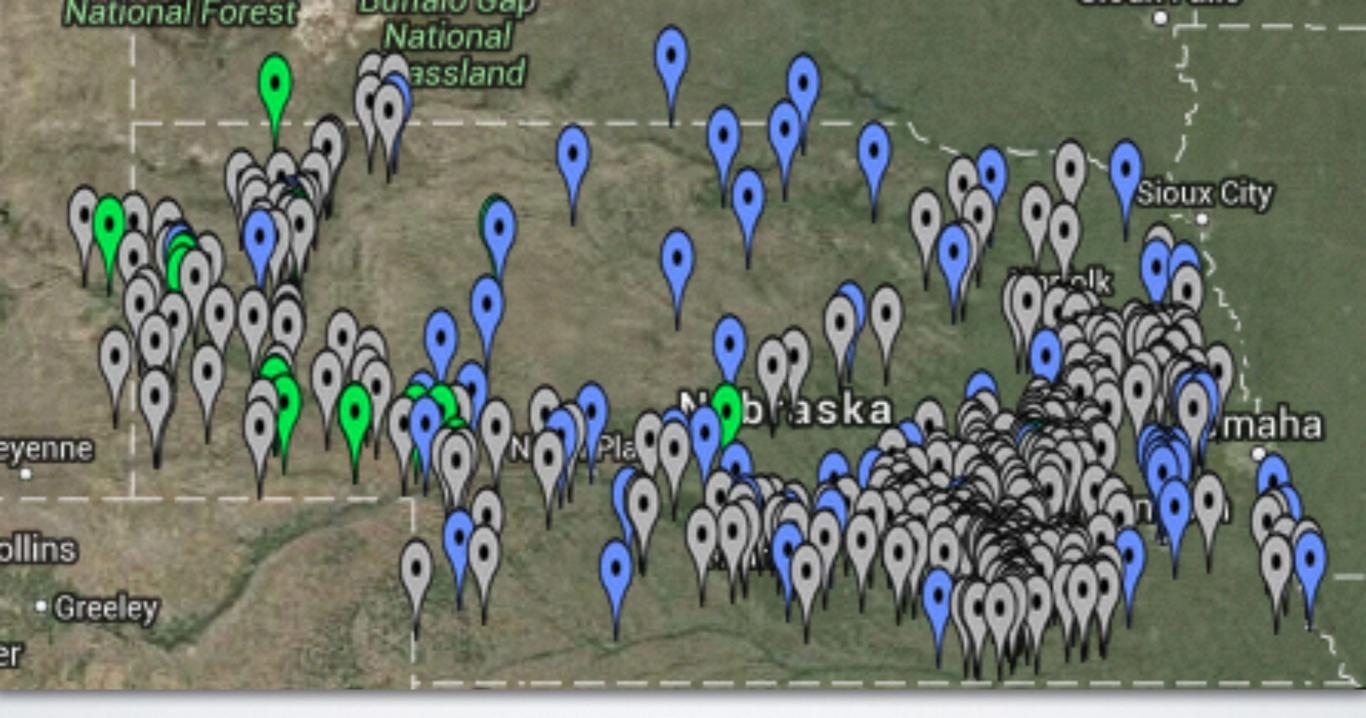


### GRANULAR MATRIX SENSORS



#### SCAL


PROBABLY HAS MORE SOIL MOISTURE SENSING DEVICES PER UNIT AREA THAN ANY OTHER PLACE!




#### NAWMN DEMONSTRATION AND TECHNOLOGY IMPLEMENTATION SITES


Irmak et al. (2008) Statewide soil moisture monitoring locations

#### HOW DO WE GETTHE DATA... OUT?






SOIL MOISTURE MONITORING TECHNOLOGIES

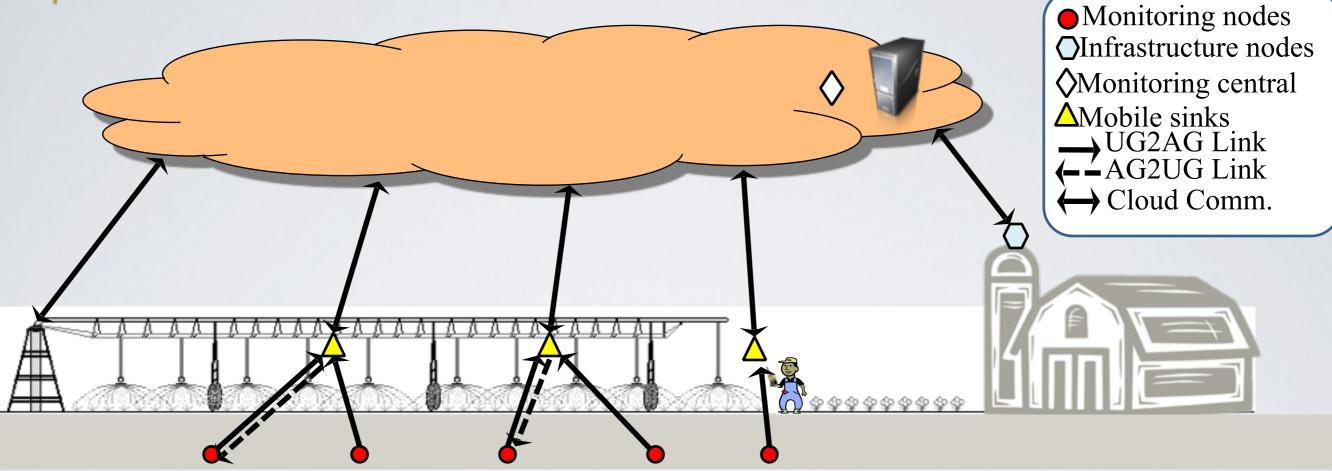


- Monitor single location (a single root)
  - Cannot capture field variability (soil type, runnoff, topology, etc)
  - VRI → high cost





# WIRELESS UNDERGROUND SENSOR NETWORKS

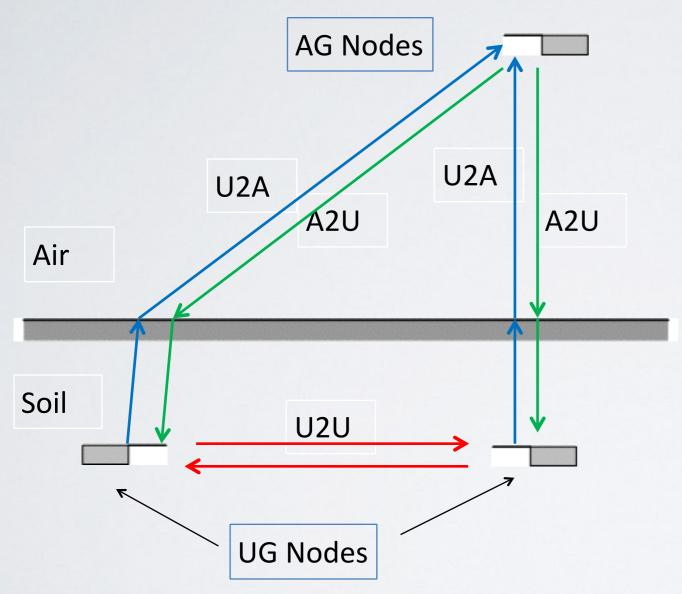


- On-board sensing capabilities (soil moisture, temperature, salinity,)
- Communication through soil
- Real-time information about soil and crop conditions

I. F. Akyildiz and E. P. Stuntebeck, "Wireless underground sensor networks: Research challenges," Ad Hoc Networks Journal (Elsevier), vol. 4, pp. 669–686, July 2006.

- Inter-connection of heterogeneous machinery and sensors
- Complete autonomy on the field

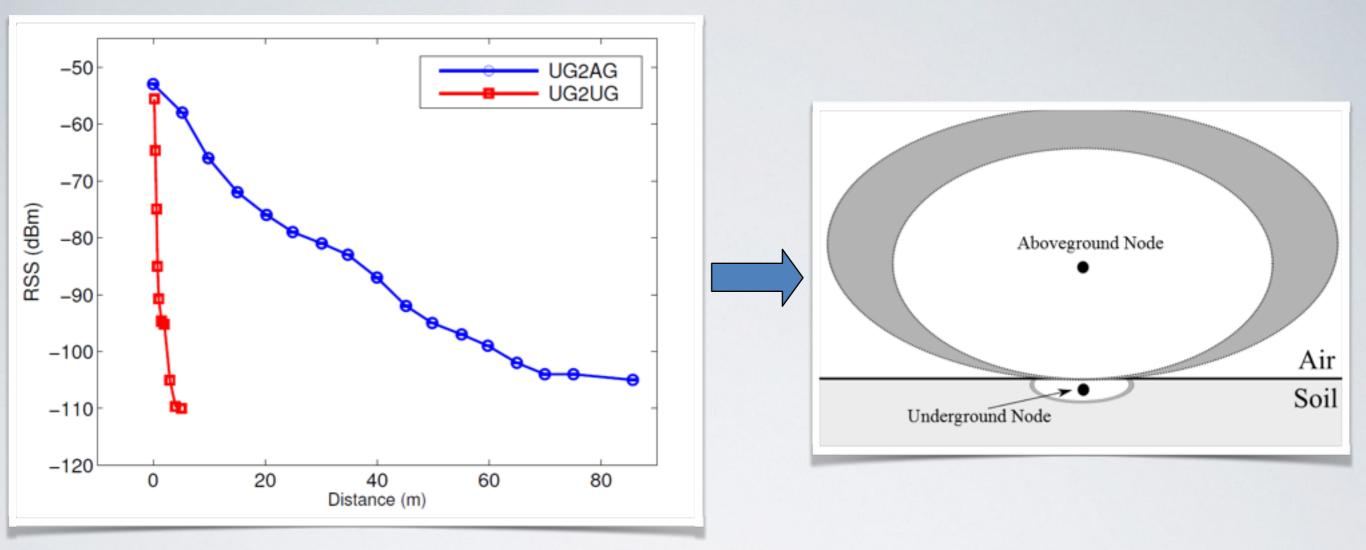
# WIRELESS UNDERGROUND CHANNEL



- Two types of nodes
  - Underground nodes
  - Aboveground nodes
- Three channels [1,2]
- Underground-to-underground (U2U)
- Aboveground-to-underground (A2U)
- Underground-to-aboveground (U2A)


 M. C. Vuran and I. F. Akyildiz, "Channel model and analysis for wireless underground sensor networks in soil medium," Physical Communication, vol. 3, no. 4, pp. 245–254, December 2010.

[2] X. Dong, M. C. Vuran, and S. Irmak, "Autonomous Precision Agriculture Through Integration of Wireless Underground Sensor Networks with Center Pivot Irrigation Systems," Ad Hoc Networks (Elsevier), vol. 11, no. 7, pp. 1975-1987, Sept. 2013.



X. Dong and M. C. Vuran, "Environment Aware Connectivity in Wireless Underground Sensor Networks," in **Proc. IEEE INFOCOM '13**, Torino, Italy, April 2013.

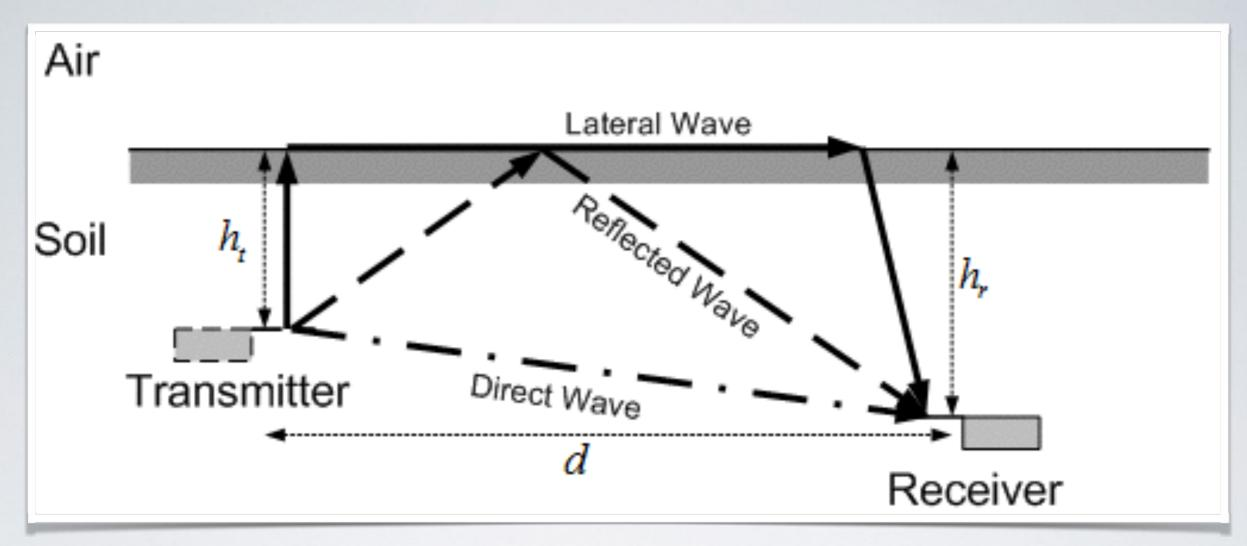
#### WIRELESS UNDERGROUND CHANNEL



A. Silva and M. C. Vuran, ``Development of a Testbed for Wireless Underground Sensor Networks, '' EURASIP Journal on Wireless Communications and Networking, 2010.

#### UNL-SCAL UNDERGROUND SENSING AND COMMUNICATION TESTBED

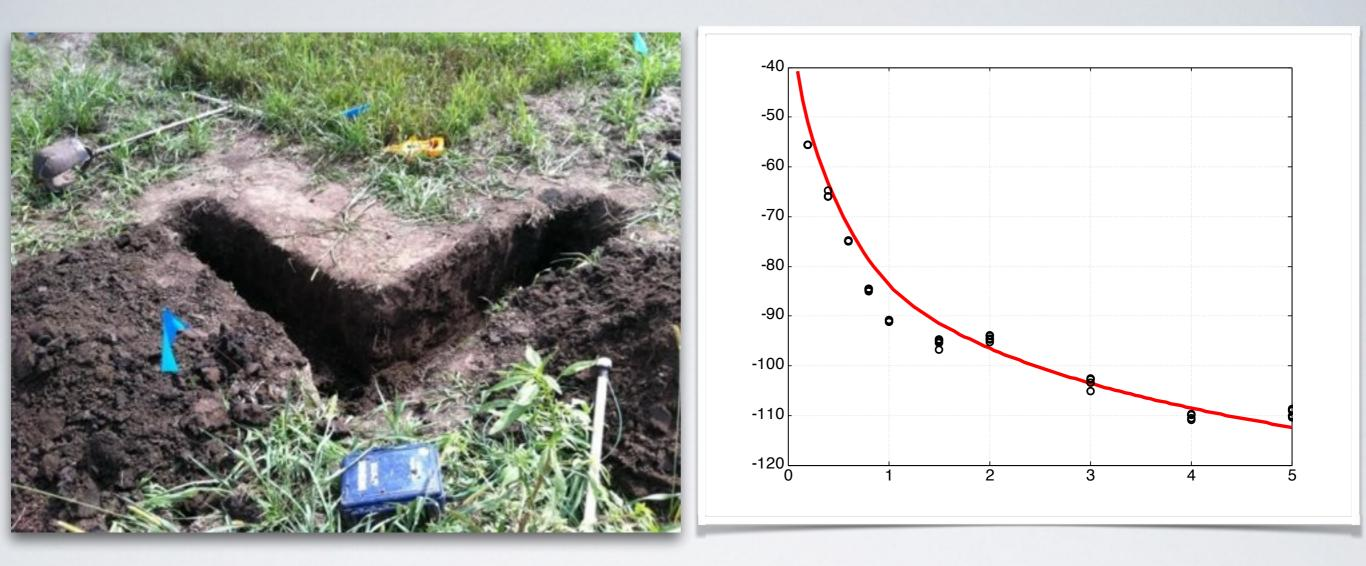
Characterizing Wireless Underground Communications...



X. Dong and M.C. Vuran, "A channel model for wireless underground sensor networks using lateral waves," in Proc. IEEE Globecom '11, Dec. 2011

## IN SPACE...

Closed-form model for underground-to-underground communication



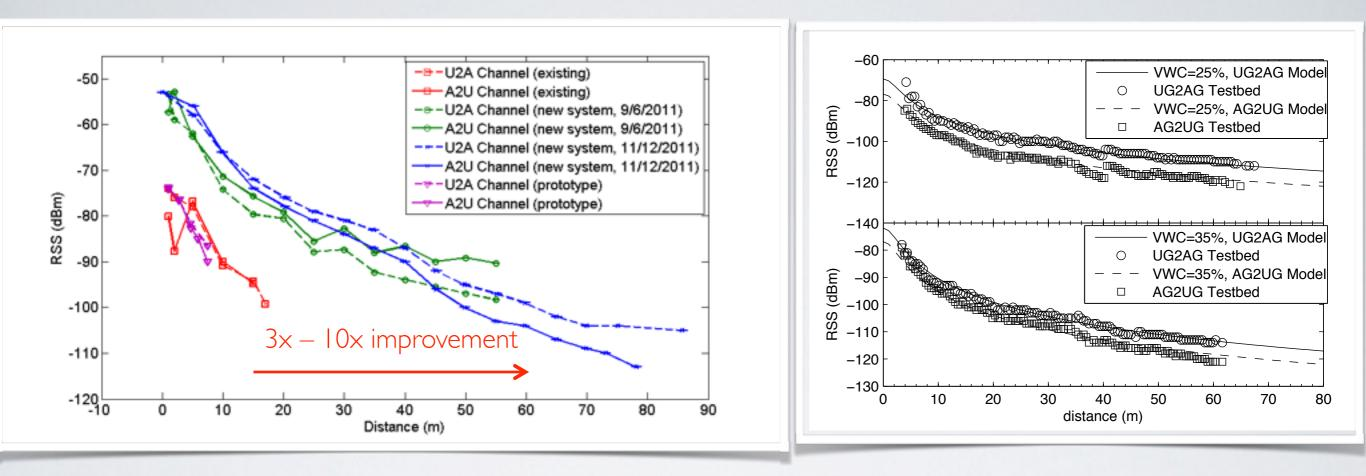
X. Dong and M.C. Vuran, "A channel model for wireless underground sensor networks using lateral waves," in Proc. IEEE Globecom '11, Dec. 2011

#### IN SPACE... Model validation with empirical results



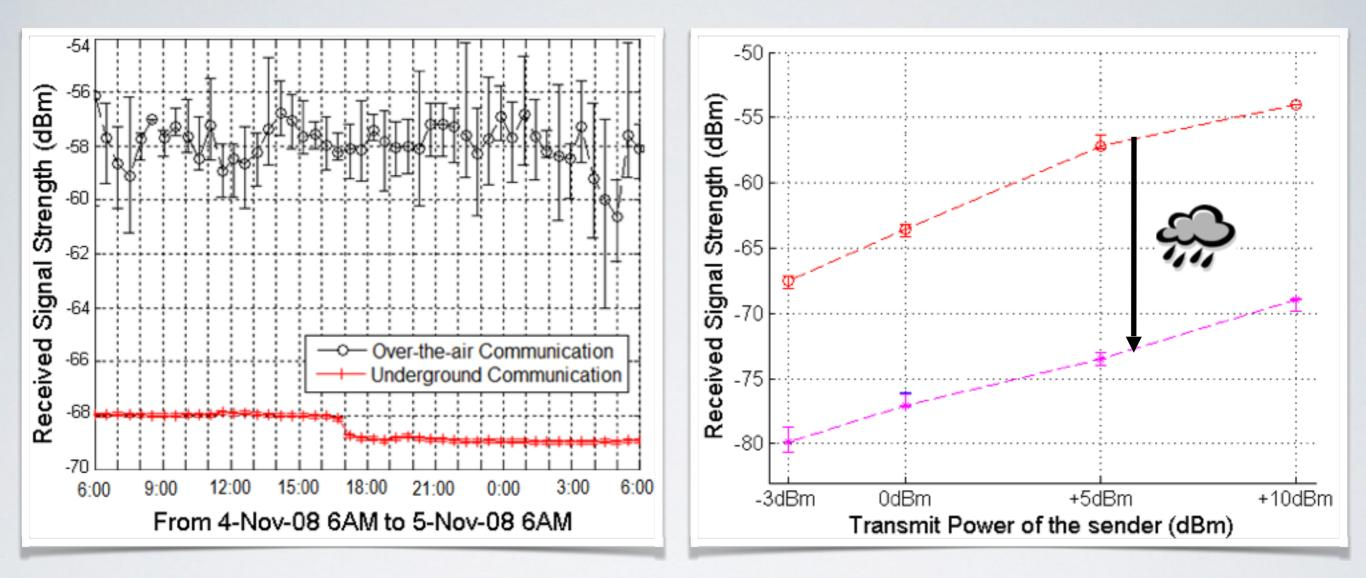
A. Silva and M. C. Vuran, ``Communication with Aboveground Devices in Wireless Underground Sensor Networks: An Empirical Study, Proc. IEEE ICC '10, Cape Town, South Africa, May 2010.

IN SPACE... Communication from Soil



X. Dong, M. C. Vuran, and S. Irmak, "Autonomous Precision Agriculture Through Integration of Wireless Underground Sensor Networks with Center Pivot Irrigation Systems," Ad Hoc Networks Journal, vol. 11, no. 7, pp. 1975-1987, Sept. 2013.

#### IN SPACE... Communication from Soil



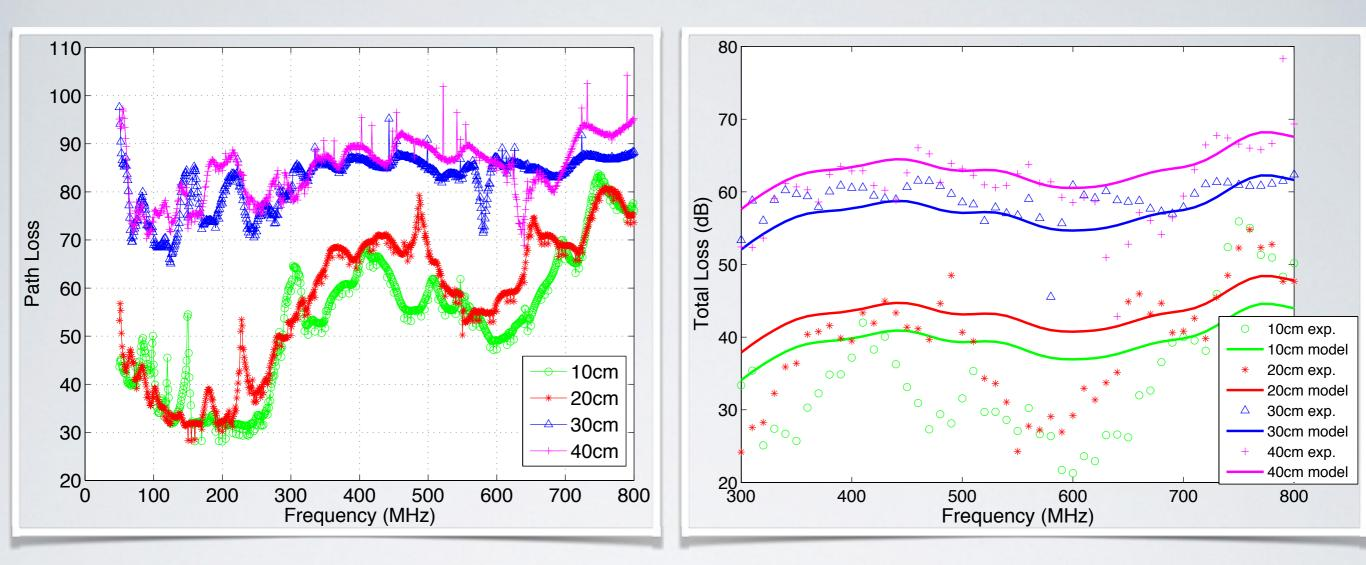
### IN TIME...

Temporal characteristics of wireless underground communication channel



# IN FREQUENCY...

First software-defined radio experiments for wireless underground communications in the 300-800 MHz range



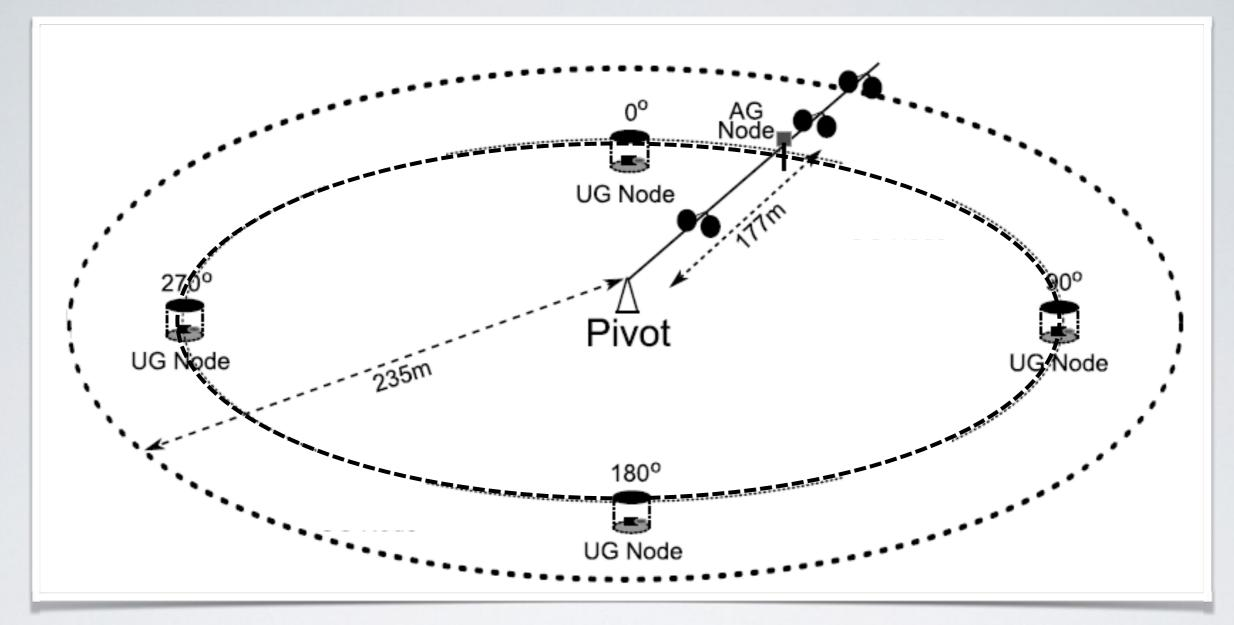
# IN FREQUENCY...

Path loss experiments and modeling in 300-800 MHz



X. Dong, M. C. Vuran, and S. Irmak, "Autonomous Precision Agriculture Through Integration of Wireless Underground Sensor Networks with Center Pivot Irrigation Systems," Ad Hoc Networks Journal, vol. 11, no. 7, pp. 1975-1987, Sept. 2013.

#### WUSN CENTER PIVOT INTEGRATION



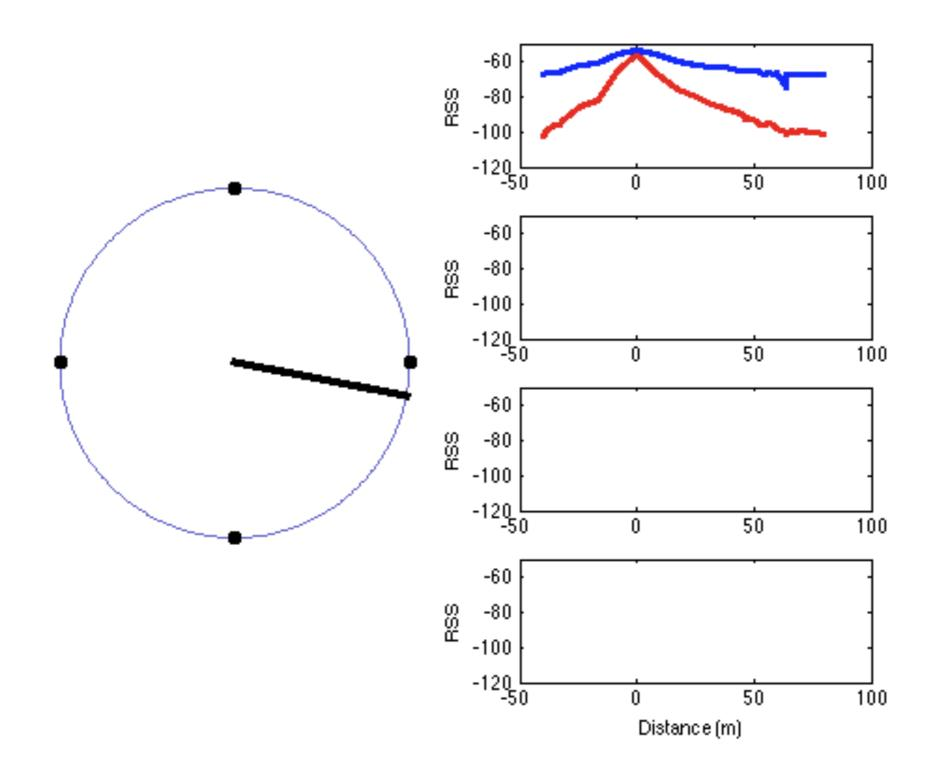
J. Tooker, X. Dong, M. C. Vuran, and S. Irmak, "Connecting Soil to the Cloud: A Wireless Underground Sensor Network Testbed," demo presentation in IEEE SECON '12, Seoul, Korea, June, 2012.

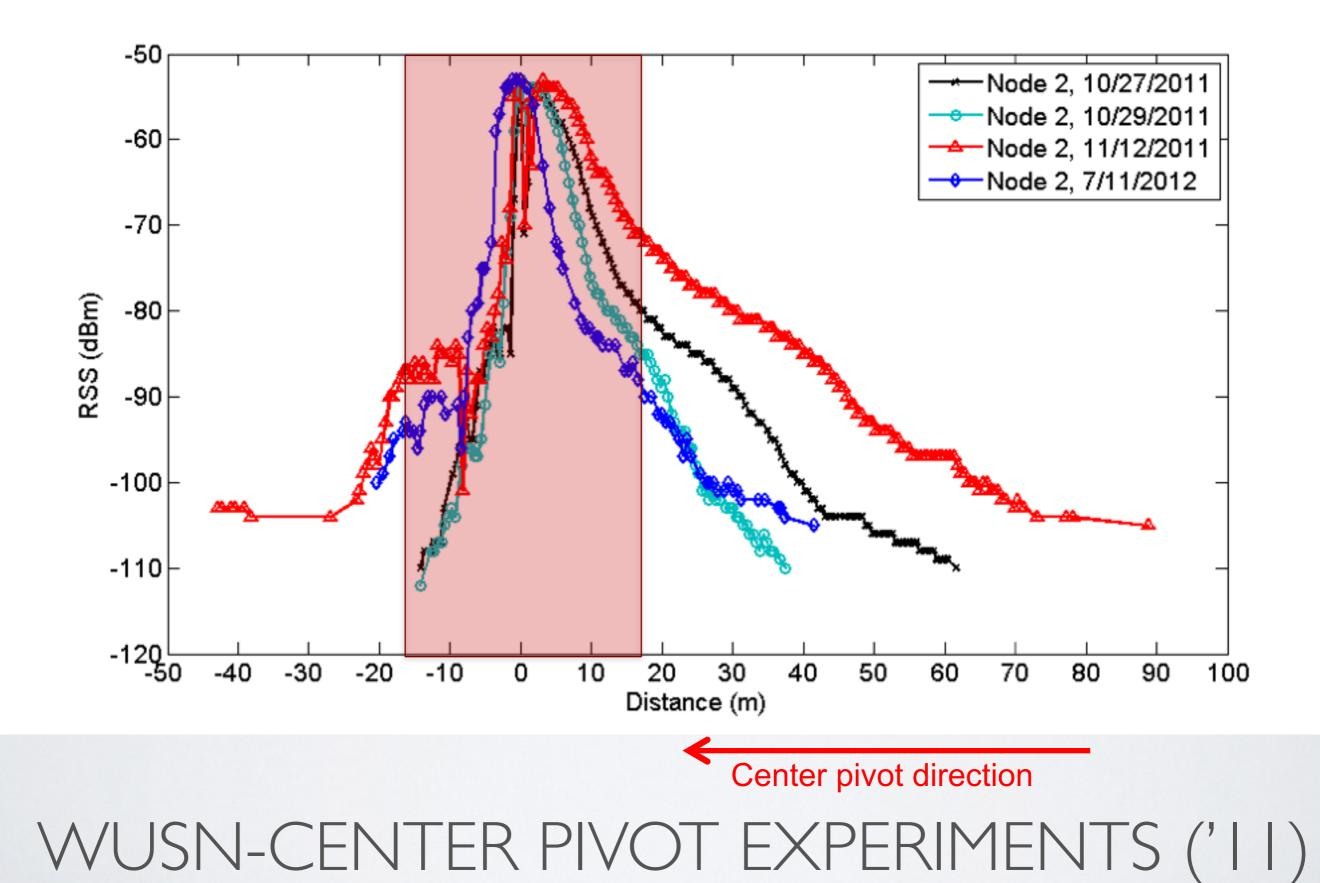
### EXPERIMENT SETUP

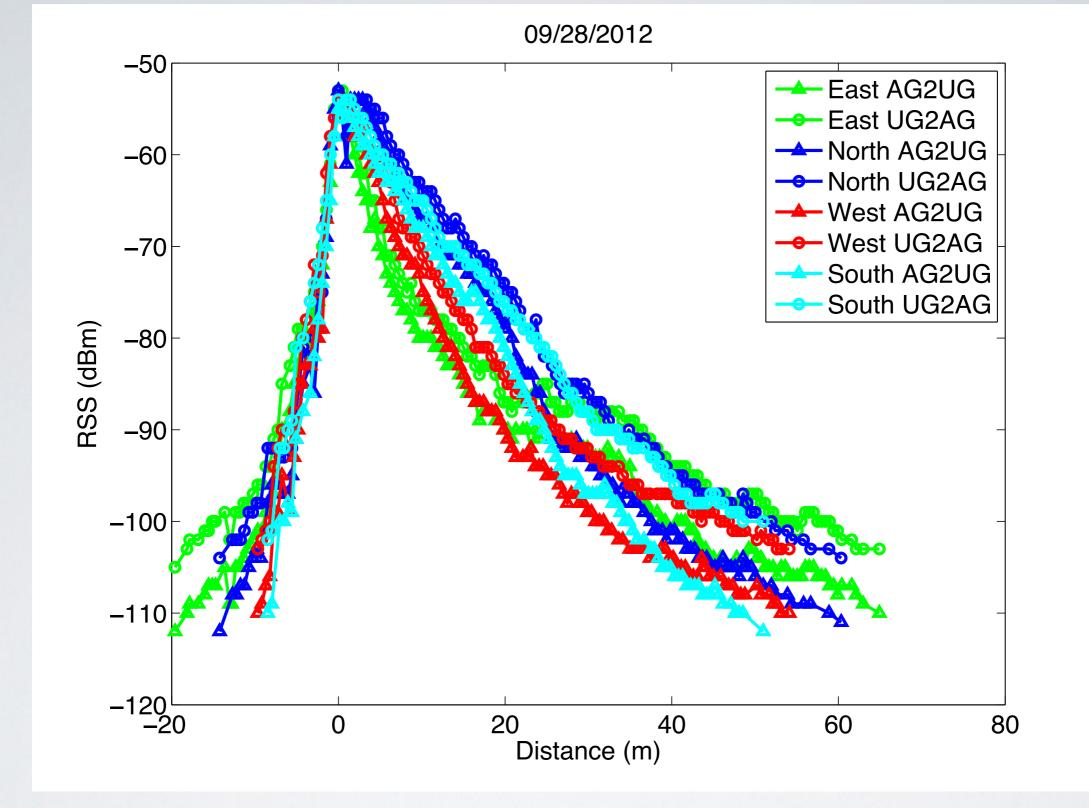


#### WUSN CENTER PIVOT INTEGRATION

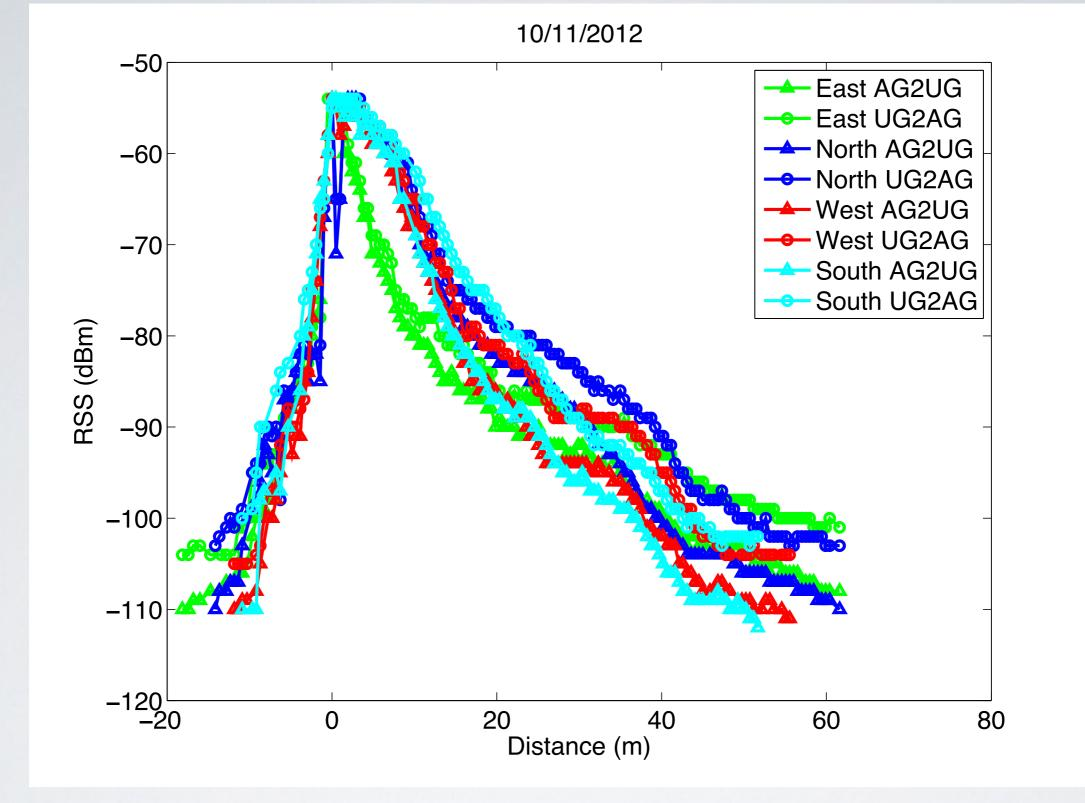




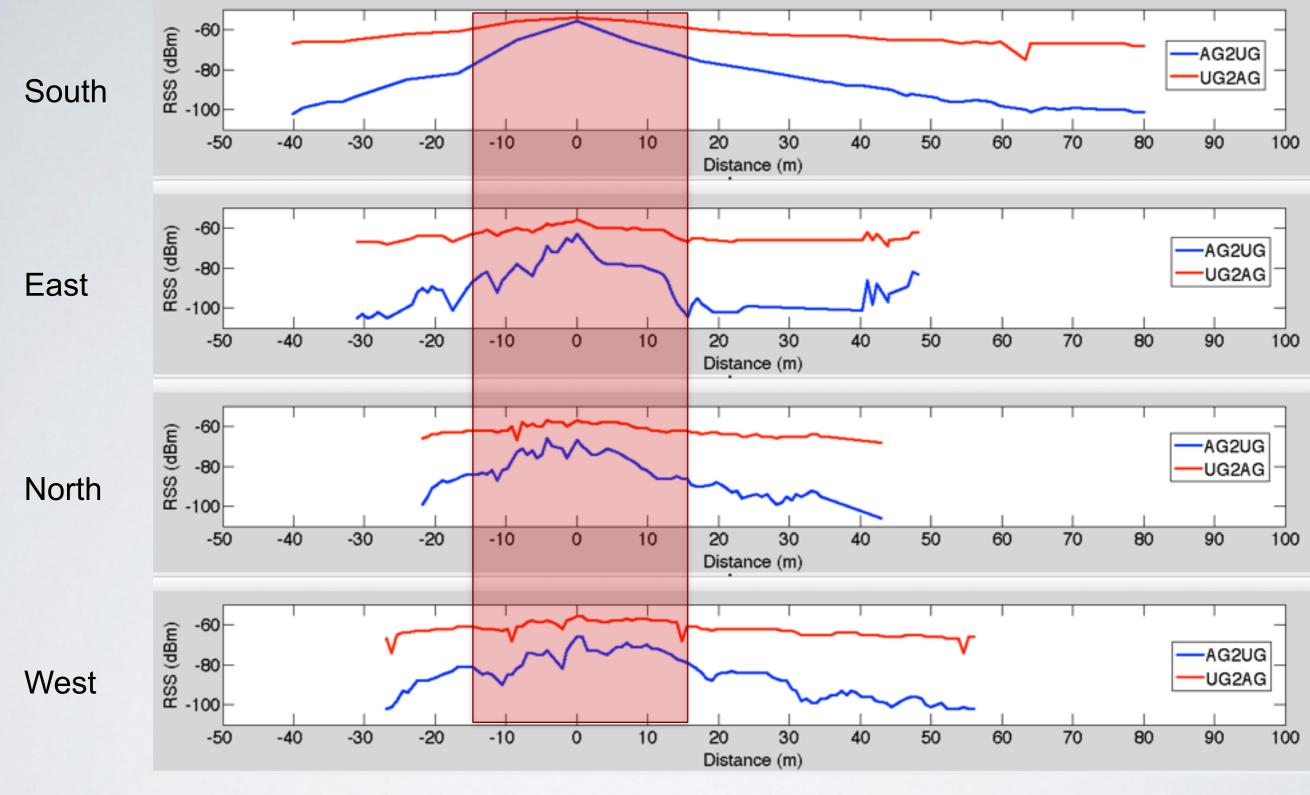




WUSN-CENTER PIVOT EXPERIMENTS ('12)



WUSN-CENTER PIVOT EXPERIMENTS ('12)



WUSN-CENTER PIVOT EXPERIMENTS ('13)





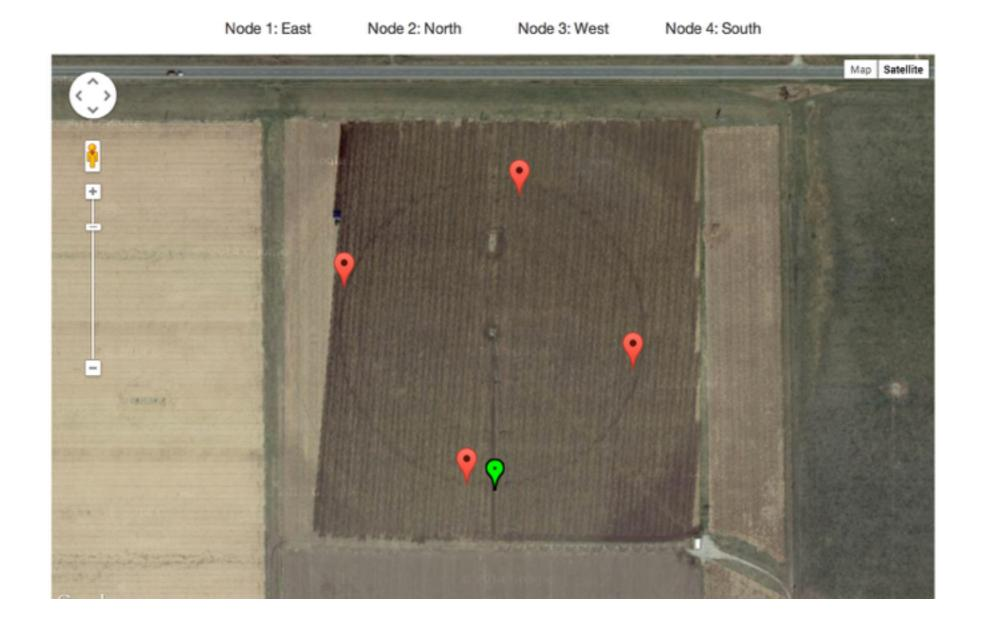
# 2014 DEPLOYMENTS

#### Web Interface

#### CPN WUSN Viewer GPS View Data View

#### Agriculture 2.0

Use the above menu to navigate between the GPS and Data views. The GPS view depicts the location of the underground nodes. In addition, the GPS view marks the node on the center pivot. Furthermore, the green marker denotes the currently connected underground node. The data view illustrates the soil moisture collected by the underground nodes over time.

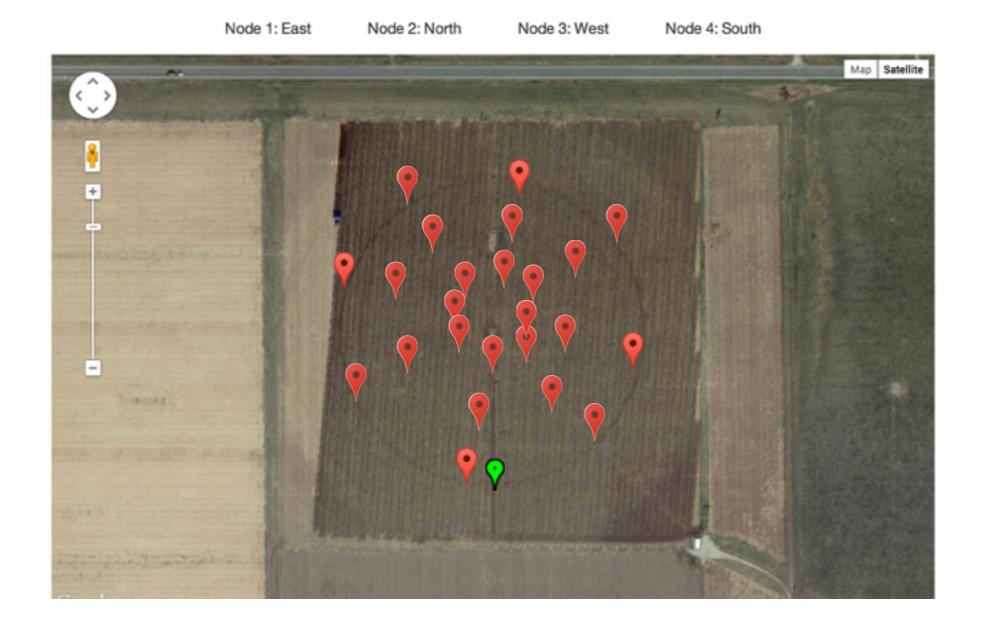


#### Web Interface

#### CPN WUSN Viewer GPS View Data View

#### Agriculture 2.0

Use the above menu to navigate between the GPS and Data views. The GPS view depicts the location of the underground nodes. In addition, the GPS view marks the node on the center pivot. Furthermore, the green marker denotes the currently connected underground node. The data view illustrates the soil moisture collected by the underground nodes over time.











**Mehmet Can Vuran** (PI)

#### Nebraska Smart Irrigation Management with Wireless Underground Sensors






Lincoln



Xin Dong (EL)

41

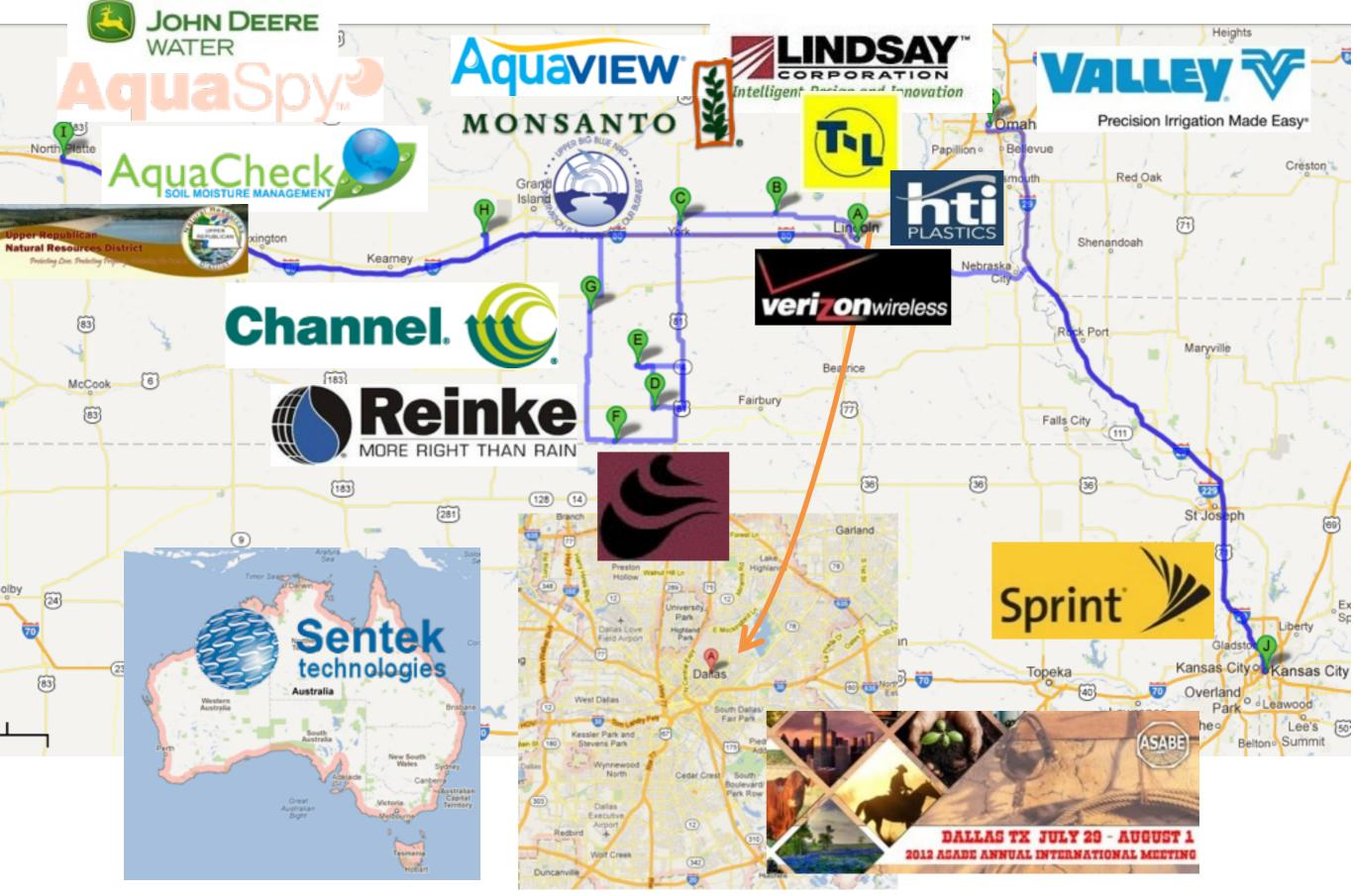


Stephen E. Reichenbach (IM)



**Suat Irmak** (DE)

#### On The Road



#### What would you ask, if you could talk to your soil?

# QUESTIONS?

Wise-Irr

Wildsense, LLC

